ST. JOHNS RIVER WATER MANAGEMENT DISTRICT

INVITATION TO SUBMIT OFFER (ITO) #LRS 1532 TO LEASE PROPERTY FOR USE AS APIARY SITES

The Governing Board of the St. Johns River Water Management District ("District") requests offers from qualified Respondents for an apiary lease. The Property available is approximately 4.25 acres (.25 acres per site), with 17 colony site locations, with authorization of up to 100 colonies per site. All sites are inclusive of at least 10 acres for foraging. All colonies must be at least a minimum of 100 feet from any trail, unless specific written approval is provided for an exemption by the District's Land Manager. The sites are located in six of the District's Conservation Areas known as Newnans Lake Conservation Area, Longleaf Flatwoods Reserve, Lochloosa Wildlife Conservation Area, Orange Creek Restoration Area, Silver Springs Forest and Rice Creek Conservation Areas. These conservation areas are located in Alachua, Putnam, and Marion Counties. See maps attached as Exhibit "A" for approximate locations. Please review the requirements and specifications herein. The lease term is for 5 years.

Interested parties must respond to the solicitation below by 2 p.m. on January 24, 2019. ITO packages may be obtained from the District's website at http://www.sjrwmd.com/land/apiarylease or by calling Diana Bankhardt, at (386) 329-4557.

PROPOSED SCHEDULE

December 14, 2018	Advertisement/Release of Invitation to Offer
January 10, 2019	Voluntary Inspection of Property at 11:00 a.m. to begin at Longleaf Flatwoods Field
	Station, 10742 South County Road 32, Hawthorne, Florida 32640.
January 15, 2019	Last day for potential respondent requests for a written interpretation or correction to
	original ITO documents.
January 24, 2019	Responses Due to Invitation to Offer at 2:00 p.m. on January 24, 2019. Opening will
	occur at this time. *
January 30, 2019	Notice of Intent to Award (see District website)
February 5, 2019	Request for Executive Director's authorization of lease.

^{*}Denotes a public meeting.

VOLUNTARY SITE VISIT

The Property is leased as is. By providing an offer, Lessee is acknowledging satisfaction with the suitability and condition of the Property. Attendance at the voluntary site visit is not required by a company representative to qualify to submit an offer; however, it is beneficial for understanding the site conditions and to ask questions about the Property and District requirements.

On January 10, 2019, the District will conduct a VOLUNTARY site visit starting at 11:00 a.m. eastern.

Location: The meeting place for the site visit will be the Longleaf Flatwoods Field Station. The 911 address of the site visit starting point is 10742 South County Road 325, Hawthorne, Florida 32640. A 4x4 vehicle is recommended, but not required for the site visit.

Additional facts regarding the locations are provided below to assist prospective Respondents in determining their interest in leasing these properties.

- All areas have black bears so an electric fence is required.
- All areas have seasonal hunting.
- Seasonal flooding is possible at most sites.
- Portions of Lochloosa Conservation Area and Orange Creek Restoration Area have cattle leases.
- Most areas will have prescribed burns every 2-5 years; however, hives normally do not need to be removed.
- Most areas are a mix of pine flatwoods and wetlands. Orange Creek Restoration Area has a quite a bit of bahia grass pasture.

OPENING OF OFFERS

Date, January 24, 2019 at 2 p.m.
St. Johns River Water Management District Headquarters
4049 Reid Street, Palatka, Florida, 32177
(Room number available at Reception Desk on day of opening)

Special accommodations for disabilities may be requested through Diana Bankhardt, or by calling (800) 955-8771 (TTY), at least five business days before the date needed.

_		- -	-		_		•	
reason below	w and drop this	page in the mail t	o the Project	Manager or	email the Proj	ject Manager with	n your reason. H	eı
contact infor	rmation is below	•						
								_

Please help make our leasing process better: If you decide not to make an offer, please take a moment and state your

PART I: INSTRUCTIONS TO RESPONDENTS

 PROJECT MANAGER. All inquiries related to this Invitation to Offer should be directed to the Project Manager:

Diana Bankhardt, Associate Real Property Specialist/Project Manager

4049 Reid Street, Palatka, FL 32177

Phone: (386) 329-4557

E-mail: dbankhardt@sjrwmd.com
Real Estate Services Program

2. WHERE TO DELIVER OFFER. All offers must be submitted in sealed envelopes with the OFFER NUMBER and opening time and date (as advertised) clearly marked in large, bold, and/or colored lettering (visible on the outside of the envelope) to:

St. Johns River Water Management District

ITO #LRS 1532

ATTN: Diana Bankhardt Real Estate Services Program 4049 Reid Street

Palatka, FL 32177

Please note that the United States Postal Service does not deliver regular mail or express mail to the above address. The District's experience is that Federal Express and United Parcel Service will. When using these postal services remember to insure the outer envelope clearly identifies ITO number and opening date and time.

The Florida Public Records Act, section 119.071(1)(b), Fla. Stat., exempts sealed bids from inspection, and copying until such time as the District provides notice of an intended decision, pursuant to section 120.57(3)(a), Fla. Stat., or until 30 days after the bid opening, whichever is earlier. This exemption is not waived by the public opening of the bids.

Unless otherwise exempt, Respondent's submittal is a public record that is subject to disclosure upon expiration of the above exemption. If any information submitted with the bid is a trade secret as defined in section 812.081, Fla. Stat., and exempt from disclosure pursuant to 815.04, Fla. Stat., Respondent must clearly identify any such material as "CONFIDENTIAL TRADE SECRET" in its bid and explain the basis for such exemption. The District reserves the right, in its sole judgment and discretion, to reject a bid for excessive or unwarranted assertion of trade secret confidentiality and return the bid to Respondent.

3. **OFFER OPENING AND AWARD.** Respondents or their authorized agents are invited to attend the offer opening. The offers will be opened and read at the time and place specified above. The District will determine the highest offer for responsive and responsible Respondent. Once that process is complete, the District shall publish

its notice of intent to lease the Property. If there is a tie, the award shall be made by coin flip. The estimated date for the notice is within two weeks after the opening of the offers.

- 4. **RIGHT OF CURRENT LESSEE.** A part of this Property is currently under lease. If new lease is awarded to different lessee, the current lessee(s) will be given notice to vacate on or before January 31, 2019, and the current lessee will be given a minimum of 30 days to remove apiaries and personal property. The initial term of the new lease is anticipated to commence March 4, 2019. If the current Lessee retains the lease by becoming the awarded Respondent hereunder, the current lessee's current lease will be terminated immediately upon the full execution of the new lease agreement.
- 5. **PREPARATION AND ORGANIZATION OF DOCUMENTS.** Respondents **must** submit the following fully executed documents on reproduced copies of the attached forms provided in PART III: FORMS.
 - a. Offer Response Form
 - b. Respondent Qualifications and Reference Form
 - c. Submit a copy of your current Apiary Certificate from FDACS
 - d. Certificate as to Business Entity Active Status (if applicable)
 - e. Revenue Offer Schedule

Respondents are requested to submit the original and one copy of their offer package in the form and manner specified below. All blank spaces completed on the ITO documents must be typewritten or legibly printed in ink. Respondent must specify the revenue per site offered on Revenue Offer schedule.

6. **INQUIRIES AND ADDENDA.** District staff are not authorized to orally interpret the meaning of the General Conditions or other Agreement documents, or correct any apparent ambiguity, inconsistency, or error therein. In order to be binding upon the District, the interpretation or correction must be given by the Project Manager and must be in writing. The Project Manager may orally explain the District's procedures and assist Respondents in referring to any applicable provision in these documents, but the Respondent is ultimately responsible for submitting the offer in the appropriate form and in accordance with written procedures.

Every request for a written interpretation or correction must be received by January 15, 2019 in order to be considered. Requests may be submitted by e-mail at dbankhardt@sjrwmd.com. Interpretations, corrections, and supplemental instructions will be communicated by written addenda to this solicitation posted on the District's website at http://www.sjrwmd.com/lands/apiary-lease/ and emailed to all prospective Respondents (at the respective email addresses that were provided to the District at the site visit held on January 10, 2019, furnished for such purposes) not later than five days before the date fixed for the opening of offers.

Submission of an offer constitutes acknowledgment of receipt of all addenda. Offers will be construed as though all addenda have been received. Failure of the Respondent to receive any addenda does not relieve Respondent from any and all obligations under this ITO, as submitted. All addenda become part of the Agreement.

- 7. **MINIMUM QUALIFICATIONS.** The minimum qualifications necessary to qualify for this lease to be awarded is 1) a current Certificate of Apiary Registration for an apiary operation issued by the Florida Department of Agricultural and Consumer Services Division of Plant Industry (FDACS), 2) one-year's experience managing an Apiary as of the date responses are due to the District along with 3 references and any other documentation required to validate proof of meeting this requirement, and 3) any and all licenses, permits and certifications as may be required by Federal, State and local law, rules and regulations.
- 8. Irrespective of the minimum qualifications stated above, the District may make such investigations, as it deems necessary to determine the ability of the Respondent to perform the Lease terms. The District reserves the right to reject any offer if the evidence submitted by such Respondent and/or the District's independent investigation of such Respondent fails to satisfy the District that such Respondent is properly qualified to carry out the obligations of the Lease and manage the apiaries and Property in a manner acceptable to the District. The District reserves the right to waive minor deviations in an otherwise valid offer.

9. GENERAL CONDITIONS.

- a. **INTERNET AVAILABILITY**. District Invitations to Offer, changes, delays, addenda, and questions and answers are available for review and download at http://www.sjrwmd.com/lands/apiary-lease/. Persons/firms receiving this ITO are responsible to check for any changes or addenda.
- b. **DEVELOPMENT COST.** Neither the District nor its representative will be liable for any expenses incurred in connection with preparation of an offer for this ITO. All offers should be prepared simply and economically providing a straightforward and concise description of the Respondent's ability to meet the requirements of this ITO. Respondents are responsible for all costs associated with the preparation of their offers.
- c. CONFLICT OF INTEREST. The award hereunder is subject to the provisions of Chapter 112, Part III, F.S., as amended, governing conflicts of interest. All Respondents must disclose with their offer the name of any officer, director, or agent who is also a public employee. Further, all Respondents must disclose the name of any public employee who owns, directly or indirectly, an interest of five percent or more in the Respondent's firm or any of its branches.

The Respondent hereby agrees that, at the time of execution of an agreement, the Respondent will not be involved in any matters which adversely affect any interest or position of the District, and that the Respondent has no relationship with any third party relating to any matters which adversely affect any interest or position of the District. The Respondent will not accept during the term of the agreement, or any renewal thereof, any retainer or employment from a third-party whose interests appear to be conflicting or inconsistent with those of the District.

d. **REJECTION OF ALL OFFERS**. The District reserves the right to reject all offers and will give notice of cancellation by posting a notice on the District's website.

- e. **OFFER WITHDRAWAL**. Offers may only be withdrawn before the date and time set forth for opening of the ITO. The District must receive a signed written request to withdraw the offer from an authorized representative of the Respondent before said opening.
- f. OFFER SIGNATURE AND FORMS. An authorized representative of the Respondent must manually sign the attached Offer Response Form and Revenue Offer Schedule Form where indicated and signed in nonerasable ink in the spaces provided. All corrections made to the offer by the Respondent must be initialed. All offers must be submitted complete. Any incomplete offers will be considered non-responsive by the District.
- g. **RESPONDENT QUALIFICATIONS AND REFERENCES FORM**. The Respondent must provide evidence of meeting minimum qualifications on this form, or by documents submitted therewith, for the District to verify the minimum qualifications outlined in Paragraph 7 above are met. An incomplete Qualifications and References Form, or inability for the District to verify information provided therein via references or other means, may deem the offer as non-responsive by the District.
- h. **ASSIGNMENT OF LEASE**. No offer, after acceptance by the District, nor any Lease Agreement, shall be assigned by the Respondent. However, a Lessee may enter into a maximum of three Sub-leases, with no more than one Sub-lease per Conservation Area, and only after obtaining prior written approval from the District's Land Manager. The Lessee will shall be held responsible for all actions of Sub-lessees and shall ensure that all Sub-lessees perform in accordance with the conditions of the Lease. Should a Sub-lessee fail to perform in accordance with this Lease, District may consider Lessee in default in accordance with the terms of the lease.
- i. **EXECUTION OF LEASE**. By submitting an offer, Respondent agrees to all the terms and conditions of this ITO or Lease Agreement. Any request for revisions to the Lease Agreement must be submitted under the procedure set forth above under Paragraph 6 for Inquiries. The District will consider the request and may agree to modify the terms and conditions of the Lease Agreement in its sole discretion. The laws of the State of Florida will govern any lease agreement resulting from this ITO. The District will not agree to a provision that obligates the District to indemnify Respondent or any third party, or any other provision that is inconsistent with Florida law. The Lease Agreement must be executed by successful Respondent before execution by the District. No lease shall be formed as a result of this ITO until both the District and successful Respondent execute a lease agreement. Failure of the successful Respondent to enter into a lease within 30 days of award will result in a requirement that the successful Respondent post a bid bond for all future ITOs and may result in a cancellation of the award in this ITO.
- j. LAW COMPLIANCE. The Respondent will abide by all applicable federal, state and local laws, rules, regulations and guidelines (including but not limited to the Americans with Disabilities Act) relative to performance under this ITO. The Respondent will not discriminate against any employee or applicant for employment based on race, color, religion, sex, handicap, disability, marital status or national origin. Respondent will obtain and maintain all permits and licenses necessary for its performance under this ITO.

10. PROTEST PROCEDURES

Pursuant to §120.57(3), Fla. Stat., and Rule 28-110.003, Fla. Admin. Code, any person adversely affected by the procurement methodology described herein, or the specifications or criteria, including addenda, must file a Notice of Protest within 72 hours after receipt of the solicitation documents or addenda.

Pursuant to §120.57(3), Fla. Stat., and Rule 28-110.003, Fla. Admin. Code, any person adversely affected by a District decision or intended decision to award a contract, or to reject all bids, proposals, or qualifications, must file a Notice of Protest within 72 hours after receipt of the decision or intended decision. Pursuant to §287.042(2)(c), Fla. Stat., any person who files an action protesting the decision or intended decision must post with the District Clerk at the time of filing the formal written protest a bond, cashier's check, or money order made payable to the St. Johns River Water Management District in an amount equal to one percent (1%) of the District's estimated contract amount.

Pursuant to §120.57(3), Fla. Stat., and Rule 28-110.004, Fla. Admin. Code, the protester must also file with the District Clerk a Formal Written Protest within ten days after the date the Notice of Protest is filed with the District. The Formal Written Protest must state with particularity the facts and law upon which the protest is based.

No additional time will be added for mailing. All filings must comply with Rule 28-106.104, Fla. Admin. Code, and must be addressed to and received by the District Clerk at the District Headquarters in Palatka, Florida within the prescribed time periods. The District will not accept as filed any electronically transmitted facsimile pleadings, petitions, Notice of Protest or other documents. Failure to file a protest within the time prescribed in §120.57(3), Fla. Stat., or failure to post the bond or other security required by law within the time allowed for filing a bond will constitute a waiver of proceedings under chapter 120, Fla. Stat. Mediation under §120.573, Fla. Stat., is not available.

PART II – SCOPE AND PROPERTY SPECIFICATIONS

The following provides fundamental information about the Property and is provided to assist the Respondent in preparing its offer.

- 1. **DESCRIPTION.** The Property to be leased is seventeen .25-acre colony sites, with authorization of up to 100 colonies per site. Each site is inclusive of at least 10 acres for foraging. Prospective Respondents must bid on all sites. Only one lease will be awarded for all seventeen sites. Lessee does not have to use all 17 sites continuously; some sites may be left vacant during the lease term. All colonies must be at least a minimum of 100 feet from any trail, unless specific written approval is provided for an exemption by the District's Land Manager. The sites are located in Alachua, Putnam and Marion Counties, Florida. Up to a maximum of 3 sub-leases may be authorized with prior written approval from the District's Land Manager. No more than 1 sub-lease per Conservation Area will be authorized. Locations are further identified via attached maps.
- 2. **Apiary Colonies**. The maximum # of colonies per site is 100. Lessee must comply with Florida Department of Agriculture and Consumer Services Beekeeper Compliance Agreement entitled "Best Management Requirements for Maintaining European Honey Bee Colonies on Non-agricultural Lands."
- 3. **TERM OF LEASE**. The term of the lease is five years from the date of commencement of the Lease Agreement.

- 4. **LEASE RATE.** The annual rent will remain the same during the 5–year term of the lease.
- 5. **OTHER TERMS AND CONDITIONS**. The Apiary Lease Agreement is attached hereto identifying all terms and conditions.

PART III – FORMS OFFER RESPONSE FORM (This form to be included in ITO submittal)

RESPONDENT:

The undersigned, as Respondent, hereby declares and certifies that the only person(s) or entities interested in this ITO as principal(s), or as persons or entities who are not principal(s) of the Respondent but are substantially involved in performance of the Work, is or are named herein, and that no person other than herein mentioned has an interest in this ITO or in the Lease to be entered into; that this ITO is made without connection with any other person, company, or parties making an offer; and that this bid is in all respects fair and in good faith without collusion or fraud.

Respondent represents to the District that, except as may be disclosed in an addendum hereto, no officer, employee or agent of the District has any interest, either directly or indirectly, in the business of Respondent to be conducted under the Lease, and that no such person shall have any such interest at any time during the term of the Lease, should it be awarded to Respondent.

Respondent further declares that it has examined the agreement and informed itself fully in regard to all conditions pertaining to this solicitation; it has examined or had the opportunity to examine and waives any objection to the Property; it has read all of the addenda furnished before the ITO opening, as acknowledged below; and has otherwise satisfied itself that it is fully informed relative to the Lease and the Property.

Respondent agrees that if its Offer is accepted, Respondent shall contract with the District in the form of the attached Lease Agreement and shall furnish everything necessary to comply with the conditions specified in the ITO and Lease and shall furnish the required evidence of the specified insurance.

Acknowledgment is hereby made of the following addenda (identified by number) received:

Addendum No.	Date	Addendum No.	Date
			
			
RESPONDENT NA	ME: (Company Name as	Contained on Corpora	ate Seal)
Mailing Address			
Telephone Number	Fax Number	Email Add	ress
Respondent Author	rized Signature	Date Print Name a	and Title

RESPONDENT QUALIFICATIONS AND REFERENCES FORM

(This form to be included in ITO submittal)

MINIMUM QUALIFICATIONS: Respondent must have a minimum of one year of experience in managing an apiary operation as of the date the response is due and a current FDACS Certificate of Apiary Registration. At a minimum, the Respondent must provide a copy of the required Certificate of Apiary Registration, any and all licenses, permits and other certifications required by Federal, state, and local laws; and three references as to their meeting the minimum one year's experience of managing an apiary operation.

1.	Reference's Business Name:		
	Contact Person:		_
	Address:		_
	Phone Number:		_
	E-mail Address (not mandatory):		_
2.	Reference's Business Name:		
	Contact Person:		
	Address:		_
	Phone Number:		
	E-mail Address (not mandatory):		
3.	Reference's Business Name:		
	Contact Person:		
	Address:		_
	Phone Number:		=
	E-mail Address (not mandatory):		
	The undersigned Respondent certifies that all re-	ferences and information provided on this Qu	ialifications and
	References Form are true and correct to the best	of his/her knowledge.	
Ma	uiling Address		
Te	lephone Number Fax Number	Email Address	
RE	SPONDENT COMPANY'S NAME (as identified	d at http://www.sunbiz.org/)	
Re	spondent Authorized Signature Date	Print Name and Title	

<u>CERTIFICATE AS TO ENTITY</u> (This form to be included in ITO submittal)

The below entity is organized under the law of the State of; is authorized by law to	respond
to this Invitation To Submit Offer To Lease Property For Use As Apiary Sites and to perform all work and furnish n	naterials
and equipment required under the Lease Agreement, and is authorized to do business in the State of Florida.	
Entity Name:	
Type of Entity (Corp, LLC, Partnership):	
Principal Address:	
Registration No.	
Registered Agent & Address:	
Name of Entity:	
By:	
Title:	
(Affix Seal)	
Attestation of Corporate Secretary (or witnesses if not a Corporation):	
The full names and business or residence addresses of persons or firms interested in the foregoing ITO as principals, managers, or partners of Respondent are as follows (specifically include the President, Secretary and Treasurer and held for a corporation/include the manager(s) or managing members for a limited liability company/include the par a partnership).	doffices
Identify any parent, subsidiary or sister entities involving the same or substantially the same officers, directors, mor partners that will or may be involved in performance of the activities under the ITO, and provide the same information requested above on a photocopy of this form.	
If applicable, attach a copy of a certificate to do business in the State of Florida, or a copy of the application that I accepted by the State of Florida to do business in the Sate of Florida, for the Respondent and/or all out-of-state entri	
are listed pursuant to this form.	

REVENUE OFFER SCHEDULE (This form to be included in ITO submittal)

Invitation to Submit Offer to be opened at 2:00 p.m., on January 24, 2019.

TO: ST. JOHNS RIVER WATER MANAGEMENT DISTRICT

In accordance with the advertisement requesting offers from qualified Respondents for the lease of apiary sites in the District's West Region, identified in ITO #LRS 1532, the under-signed proposes to enter into the Lease Agreement and pay the District the following lease fees:

The Respondent (potential Lessee) agrees to pay the LESSOR (DISTRICT) an annual lease fee as identified below. Any current or past Lessee of the District in default for violation of the entity/individual's current or prior District lease may be deemed disqualified and such submittal may be rejected for not meeting minimum qualifications.

For Total Offer:							
Offer of fee to be paid per	.25-acre site:						
# Of sites: 17							
TOTAL ITO OFFER for	annual lease fee (AU	Fee x # of sites) =					
TOTAL OFFER FOR ANNUAL LEASE FEE IN WORDS							
	nd conditions as set for	_	representative, that I have fully read of such ITO, shall comply with	i			
RESPONDENT NAME: (Legal Name of corpora	tion, limited liability compar	ny or partnership, if applicable)				
Mailing Address							
Telephone Number	Fax Number	Email Address					
Authorized Signature	Date	Print Name and Title					

EXHIBIT "A" APIARY LEASE AGREEMENT

THIS LEASE AGREEMENT ("Lease") is made and entered into this day of 2019, by and
between the ST. JOHNS RIVER WATER MANAGEMENT DISTRICT, a public body existing under Chapter
373, Florida Statutes, whose mailing address is Post Office Box 1429, Palatka, Florida 32178-1429 (hereinafter
"District"), and d/b/a, whose mailing address is
(hereinafter "Lessee"). Wherever used herein, the terms "District" and "Lessee" include their officers, agents,
employees, contractors, or assigns, the heirs and legal representatives of individuals, and the successors of
corporations, partnerships, public bodies, and quasi-public bodies.
WHEREAS, District is the owner of certain real property located in Alachua, Putnam and Marion County, Florida, known as the Newnans Lake Conservation Area, Longleaf Flatwoods Reserve, Lochloosa Wildlife Conservation Area, Orange Creek Restoration Area, Silver Springs Forest and Rice Creek Conservation Areas. Lessee desires to lease a portion thereof, consisting of a total of approximately 4.25 acres, as more particularly depicted in Exhibit "A" attached hereto and made a part hereof (the "Property"), for conducting an apiary operation; and
WHEREAS , use of the Property for apiary activities as provided herein is consistent with the District's land management goals for the Property and provides interim management and security for the Property; and
WHEREAS, this Lease is being entered into by District pursuant to section 373.093, Florida Statutes.
NOW, THEREFORE, based on the above premises, which are hereby made a part of this Lease, and other good and valuable consideration, receipt of which is hereby acknowledged, the parties hereby agree as follows:
<u>Lease of Property</u> . Subject to the reservations, restrictions and obligations hereinafter set forth, the District leases to Lessee and Lessee leases from the District the right to use the Property for the specific and limited purpose of conducting and maintaining an apiary operation and for no other purpose whatsoever. This Lease does not create any easements in the Property. No act taken pursuant to this Lease shall be construed to be a pledge of credit by the District. Lessee does not have to use all 17 sites continuously; some sites may be left vacant during the lease term. Up to a maximum of 3 sub-leases may be authorized with prior written consent from the District's Land Manager. No more than 1 sub-lease will be authorized per District conservation area. Lessee will remain responsible for all aspects of the lease including the activities of any Sub-lessee and may be held in default due to actions of their Sub-lessee.
<u>Term</u> . The initial term of this Lease shall be for a period of five years, commencing on March 4, 2019, and terminating on March 3, 2024, ("Term").
Effective Date. For all purposes of this Lease, the Effective Date hereof shall mean the date when the last of the District or Lessee has executed the same, which date shall be inserted at the top of this page.
Lease Fee. Lessee shall pay District an Annual Lease Fee (the "Fee") in the amount of(\$00), based upon an annual leasing fee of \$ per site for a total of 17 apiary sites. The Fee shall be due and payable in advance, without notice or setoff, on or before the effective date, and continuing thereafter each year that this Lease remains in effect. All payments shall be made payable to District by check, money order, or electronic deposit, and, if paid by check or money order, mailed or hand delivered to the Director of Real Estate

1.

2.

3.

4.

Services Program at the address set forth in Paragraph 12, or as otherwise designated in writing by District. The Fee shall be paid free from and without regard to any claims, demands, or set-offs against the District of any kind.

- 5. <u>District's Reserved Rights</u>. All rights not expressly granted to Lessee pursuant to this Lease are reserved by the District. In addition, the District specifically reserves the rights set forth below.
 - (a) The District may use the Property for water management purposes, as the District in its sole discretion determines are necessary, provided that such use shall not unreasonably interfere with Lessee's use of the Property as authorized herein.
 - (b) The District, its officers, agents, consultants and employees, upon reasonable notice to Lessee, may enter the Property for the purpose of scientific investigation, surveying, the taking of soil borings, or such other uses as may be determined by the District, so long as such entry and use does not unreasonably interfere with Lessee's authorized use of the Property. Such persons shall promptly close and lock any gates through which they pass. Boring holes shall be promptly filled and packed to the surrounding earth level.
 - (c) The District, its officers, agents, consultants and employees, may at any reasonable time and without prior notice to Lessee, inspect the Property for the purpose of examining the condition and use thereof and otherwise determining Lessee's compliance with this Lease.
 - (d) The District may grant nonexclusive utility easements, licenses, rights-of-way and other rights or privileges to others over, under, through or across the Property, provided that such grant shall not unreasonably interfere with Lessee's use of the Property as authorized herein.
 - (e) The Property is part of a larger conservation area acquired by the District. The District reserves for its use and occupancy during the term of this Lease, rights-of-way across the Property in order to access the District's remaining lands; provided, however, that such access shall not damage or disrupt Lessee's authorized use of the Property. The location of such rights-of-way to both the Property and the remainder of the District's lands shall be discussed with Lessee; provided that the District shall make the final decision regarding the exact location and uses of such rights-of-way.
 - 6. Lease Requirements Pertaining to Use and Maintenance of the Property.
 - (a) "AS IS, WHERE IS" condition of Property. The Property is being leased to Lessee in "AS IS" and "WHERE IS" condition. The District has not determined and makes no representations that the Property is suitable for the purposes set forth herein. The District shall not bear any financial cost or obligation to Lessee as a result of this Lease.
 - (b) <u>Security</u>. As additional consideration for this Lease, Lessee shall provide, while physically present on the Property, surveillance and security for the Property, including checking gates and fences and reporting law violations, crimes and vandalism to the District and proper authorities. Lessee will, to the best of its ability, assist in protecting the Property against trespassers, poachers, and vandals. The District, through its West Region Land Manager, must be immediately notified if any lock is added to or removed from gates occupying the Property.
 - (c) <u>Additional structures</u>. Except as specifically provided herein, no additional structures (i.e., buildings, fencing, road material, etc.) or other man-made alterations will be placed on or made to the Property without prior written District consent.

- (d) <u>District coordination</u>. All activities, other than those specifically set forth herein, shall be coordinated with and approved by the District's West Region Land Manager, Jeremy Olson, (386) 972-2446, jolson@sjrwmd.com, or such other person designated by the District in writing.
- (e) <u>Lessee control of Property</u>. During the term of this Lease, Lessee is solely responsible for the conduct and control of all activities by Lessee, its employees, licensees, and invitees, on the Property. Lessee has the sole and complete duty to ensure the safety of all persons utilizing the Property in any capacity related to Lessee's use thereof. The District does not, by or through its activities in inspecting the Property and reviewing Lessee's activities thereon for the purposes of this Lease, assume any duty as to the condition of the Property with regard to the safety of Lessee, its employees, licensees, and invitees. Nor does the District assume any duty for the benefit of third parties or governmental agencies regarding compliance with permit conditions or any other matters associated with Lessee's activities under this Lease. Lessee is solely and directly responsible to any such third parties for all liability associated with its activities under this Lease.
- (f) <u>Lessee maintenance of Property</u>. Lessee, at its own expense, shall keep and maintain the Property and all Lessee improvements thereon in a good state of appearance and order. Except as provided in paragraph 7(b), Lessee is prohibited from defacing or cutting of live or dead trees, plants or plant materials. Lessee shall, at its own expense, upon expiration or termination of this Lease, surrender the Property in "same as found" condition. Lessee shall not dump or place any garbage or refuse on the Property.
- (g) <u>Lessee's personal property</u>. All personal property placed upon the Property by Lessee shall be at Lessee's sole risk of loss. Under no circumstance shall the District be liable for any damage to or loss of any such personal property. All personal property shall be removed from the Property upon expiration or termination of this Lease as otherwise provided herein. Any personal property that remains on the Property after it is required to be removed may be deemed abandoned and retained by the District as its property or disposed of in such manner as the District may see fit without accountability or liability to Lessee. Upon termination as provided in paragraph 13, or expiration of the Lease term, Lessee shall have 30 days in which to remove all of Lessee's personal property and equipment from the Property.
- (h) <u>Laws and regulations</u>. Lessee shall abide by all applicable governmental rules, regulations, ordinances and laws with respect to Lessee's use of the Property. No illegal, unlawful, offensive or immoral activities will take place on the Property.
- (i) Hunting. No hunting shall take place on the Property.
- (j) <u>Archaeology</u>. Lessee and its employees, invitees and licensees shall not collect artifacts or disturb archaeological or historic sites.

7. Additional Specific Conditions Applicable to Authorized Use of the Property

- (a) Initial placement of apiary sites must be approved by the Land Manager before installation. Placement of sites may be revised during the lease term by written approval of the District's Land Manager in advance. Any revised site locations must remain in the same county and same Conservation Area as originally designated. Lessee shall notify Regional Land Manager prior to each time that colonies are moved on and off each site during the term of this Authorization. A maximum of 100 colonies may be located at each site.
- (b) Clearing of vegetation shall be limited to small shrubs, weeds, and grasses surrounding colonies within each of the sites. Lessee shall make no other physical improvements or alterations to the Property.

- (c) During the term of this Authorization, Lessee must maintain a Certificate of Apiary Registration covering the number of colonies Lessee is keeping on the property, issued by the Florida Department of Agricultural and Consumer Services Division of Plant Industry (FDACS) and must practice Best Management Practices (BMPs) for beekeeping activities as established by FDACS. Lessee must adhere to the guidelines as provided in FDACS Beekeeper Compliance Agreement entitled "Best Management Requirements for Maintaining European Honey Bee Colonies on Non-Agricultural Lands."
- (d) Lessee's activities shall be limited to 25 acre per site as identified on attached map, Exhibit A. Apiary sites should be at least .25 miles from public parking areas and more than 100 feet from the nearest road or trail used by the public, unless apiary site has received specific Land Management approval beforehand.
- (e) All apiary sites must be permanently marked and include the name of the apiarist. Signs warning that colonies are present should be placed where they can be read by persons approaching the apiary site. Warning signs should be located at least 50 feet away from the actual colonies.
- (f) Lessee acknowledges that the District conducts certain land management activities on the Property that include but are not limited to the use of prescribed fire. Although efforts will be made to place apiaries in areas not scheduled for burning, the District does not guarantee the safety of the colonies. Fire management will not be altered in any way around apiary sites and District staff will not be responsible for defending these areas from fire.
- (g) Lessee agrees to remove colonies and all other property within 30 days following termination of this Lease. Lessee further agrees that the District shall be entitled to collect from Lessee any and all costs that the District may incur as a result of Lessee's failure to comply with this condition.

8. Insurance

- (a) Lessee must at all times maintain a <u>Commercial General Liability</u> Coverage afforded under a Commercial General Liability policy with limits not less than:
- \$300,000 each occurrence Bodily Injury, Property Damage and Personal and Advertising Injury
- \$300,000 each occurrence for Products and Completed Operations

The District its officers, employees, agents, and invitees are to be covered as an additional insured with a CG 20 26 04 13 Additional Insured – Designated Person or Organization Endorsement or similar endorsement providing equal or broader Additional Insured Coverage with respect to liability arising out of activities performed by or on behalf of the Lessee. The coverage shall contain no special limitation on the scope of protection afforded to the District, its officers, employees, agents and invitees.

The Lessee's general liability insurance shall include: (1) endorsement that waives any right of subrogation against the District; and (2) endorsement to give the District not less than thirty (30) days notice in the event of cancellation or material change. Certificates of Insurance must be accompanied by copies of the requested endorsements and provided to the District prior to this Lease becoming effective.

(b) Lessee must at all times maintain auto insurance meeting minimum Florida statutory requirements for each vehicle used on the Property.

(c) Insurance coverage must be placed with insurers having an A.M. Best rating of A-V or greater. At least ten days prior to the expiration of any required coverage, a certificate showing that such coverage has been renewed shall be filed with the District. If coverage is canceled or reduced, Lessee shall, within 30 days after receipt of notice thereof, file with the District a certificate showing that such coverage has been reinstated or provided through another insurance company. If Lessee at any time fails to obtain required insurance coverage, the District may obtain such coverage and Lessee shall reimburse the District for the cost thereof, plus 10% for administrative overhead.

9. Waiver of Liability and Indemnity.

- (a) Under no circumstance shall the District be liable to Lessee, its licensees, invitees, or Sub-lessees for damage to Lessee's, or Lessee's licensees', invitees', or Sub-lessees' personal or other property, or for death or personal injury to Lessee, its licensees, invitees, or Sub-lessees, as a result of the activities authorized by this Lease. Lessee agrees to protect, defend, save, indemnify, and hold the District harmless from and against all liability, claims, causes of action, judgments or decrees, including litigation expenses and reasonable attorneys' fees, involving damage to property or death or injury to Lessee, its licensees, invitees, Sub-lessees, or other third persons, arising from the use and occupancy of the Property by Lessee, its licensees, invitees, or Sub-lessees. In the event of any such claims made or suits filed, the District shall provide Lessee prompt written notice thereof and Lessee shall be responsible for the defense thereof.
- (b) Lessee hereby waives any claim against the District for loss of anticipated profits or other damages caused by any suit or proceeding by any third party directly or indirectly attacking the validity of this Lease or any part hereof and resulting in a judgment or decree declaring this Lease null and void, in whole or in part, or delaying the same from being carried out. In such event, the parties shall enter into renegotiation efforts to arrive at a valid agreement that is satisfactory to both parties.
- Liens and Encumbrances. Lessee must pay all lawful debts incurred by Lessee with respect to the Property and any improvements thereon authorized by Lessee. Lessee must satisfy all liens of contractors, sub-contractors, mechanics, laborers, materialmen, and employees with respect to any construction, alteration and repair of or on the Property. Lessee has no authority to create any mortgages or other encumbrances, including easements, on the Property, or liens for labor or material on or against the Property. All persons contracting with Lessee for financial assistance or any construction or other activity on the Property shall be notified by Lessee that they must look to Lessee only to secure the payment of any bill or account for work done, material furnished, or money owed during the term of this Lease. If any lien is registered on title to the Property by any Lessee contractor, Lessee shall discharge or bond such lien off title to the Property within 45 days of receipt of notice of registration of such lien.
- 11. Taxes and Assessments. Lessee is responsible for payment of all ad valorem, non-ad valorem, intangible personal property taxes, and special assessments as may be levied or assessed against the Property that are associated with Lessee's activities under this Lease, including Lessee's improvements and personal property. Lessee may, at its own expense and in its own name, contest any such taxes or special assessments. The District will cooperate fully with Lessee in any such contest when the District determines, in its sole judgment and discretion, that Lessee is being incorrectly assessed for any taxes. The District will provide the Lessee with copies of any assessments or other tax notices, so that the Lessee can file any notice of contest and pay for any tax payable by it in a timely manner.
- 12. <u>Notices</u>. All notices, consents, approvals, waivers and elections that any party is required or desires to make under this Lease shall be in writing and shall be deemed sufficiently made or given: (i) when mailed by certified mail,

postage prepaid, return receipt requested; (ii) by hand delivery to the named individuals representing the party to be notified; (iii) by private parcel delivery services for which receipt is provided to the notifying party; (iv) by facsimile transmission, or (v) by e-mail, receipt of which is acknowledged by the notified party. Notices shall be deemed to have been given and received on the date of the mailing, or if hand delivered, on the date of such delivery, or the date of receipt of facsimile transmission or e-mail. Notices shall be addressed or transmitted to the addresses set forth below or such other address that a party may designate.

District: ST. JOHNS RIVER WATER MANAGEMENT DISTRICT

P.O. Box 1429

Palatka, Florida 32178-1429 Attention: Ramesh Buch

Director, Real Estate Services Program

Phone: (386) 312-2362 Fax: (386) 329-4848

E-mail: rbuch@sjrwmd.com

Lessee:

Attention:

Address City, FL Zip Phone: E-mail:

13. Notice Termination; Remedies for Default.

- (a) Notice termination. This Lease may be terminated without cause by either party giving Sixty (60) calendar days advance written notice of such termination to the other party. In the event this Lease is terminated by the District without cause, Lessee shall receive a pro-rata refund of pre-paid Fees. In the event this Lease is terminated by Lessee without cause, pre-paid Fees shall be forfeited.
- Default; remedies for default. Lessee shall be in default for violation of any provision of this Lease, (b) including, but not limited to: (1) failure to pay rent when due; (2) assigning or attempting to assign this Lease or sub-leasing the Property without the District's prior written approval; (3) using the Property for any purpose not expressly permitted by this Lease, and (4) failure of any Sub-lessee to perform in accordance with this Lease. In the event of default, the District shall be entitled to the following independent and cumulative remedies: (1) terminate this Lease and take possession of the Property in its first and former estate, and thereupon this Lease and all of the District's obligations hereunder shall terminate and be null and void, without prejudice to the District's right to recover from Lessee any sums due hereunder; (2) institute an action for damages against Lessee; (3) obtain injunctive relief to enjoin Lessee's violations of the Lease; (4) obtain a lien against all personal property of Lessee located on the Property to secure any money owed to the District; (5) any other available remedies under Florida law. Prior to termination of this lease, the District shall provide Lessee not less than thirty (30) days written Notice of Termination, specifying the nature of the default and the date of termination. If Lessee has not cured the default within the time stated, the District shall notify Lessee thereof and this Lease shall terminate as of the date of termination specified in the Notice of Termination. Pre-paid Fees shall be forfeited.
- 14. Ownership of Improvements and Surrender of Premises.

- (a) Ownership of improvements. During the Lease term, Lessee shall not make any permanent improvements to the Property. Upon the termination or expiration of this Lease, Lessee shall remove all temporary structures constructed by Lessee on the Property; provided, however, that the District may authorize Lessee to leave a structure that the District deems to be in good condition and usable for the District purposes.
- (b) <u>Surrender of premises</u>. Lessee shall, on or before the last day of the Lease term, or upon the sooner termination for any cause set forth herein, peaceably and quietly surrender the Property to the District, together with all improvements thereon, as provided herein. If Lessee holds over or refuses to surrender possession of the Property after termination or expiration of this Lease, such holding over shall constitute a tenancy at sufferance from month to month, subject to the same terms and conditions as herein provided, except that the Fee shall be increased by 50 percent above the Fee in the month prior to the date of termination or expiration. The District does not waive its right to eviction or other remedies under Florida law by acceptance of rent during the holdover period.
- 15. Pollution. The discharge by Lessee of any fuel, oils, petroleum products, litter or other harmful or hazardous materials or wastes, as defined under the laws of the State of Florida and the United States, on the Property or other District lands is prohibited. Should any such harmful or hazardous materials or wastes be discharged by Lessee, the District shall be immediately notified. Lessee shall be solely responsible for all costs associated with any resulting, investigation, cleanup and remediation. If necessary, contaminated ground shall be excavated and disposed of as directed by the District and replaced with suitable fill material, compacted and finished with topsoil, and planted as required to re-establish vegetation. Lessee shall indemnify and hold the District harmless from any environmental damage or loss to the extent it arises from Lessee's activities on the Property.
- 16. <u>Non-Waiver of Regulatory Authority</u>. Nothing contained herein shall be construed as a waiver of or contract with respect to the regulatory and permitting authority of the District as it now or hereafter exists under applicable laws, rules, and regulations.
- 17. <u>Non-Waiver of Sovereign Immunity</u>. No provision of this Lease shall be construed as a waiver by the District of its sovereign immunity under the Constitution and laws of the State of Florida in excess of the waiver set forth in section 768.28, Florida Statutes, as it now or hereafter exists.
- 18. <u>Assignment</u>. The rights and obligations created by this Lease shall run with the land and are binding upon the parties, their successors and assigns. Lessee's rights hereunder may not be assigned, in whole or in part, without the District's prior written consent. The District's rights hereunder may be transferred in connection with a sale of the Property without Lessee's consent. However, the District shall provide Lessee written notice of any such transfer.
- 19. <u>Recording.</u> Neither this Lease nor any memorandum hereof may be recorded in the Public Records of any county in the State of Florida.
- 20. Governing Law; Attorney's Fees; Waiver of Jury Trial. This Lease shall be construed and interpreted according to the laws of the State of Florida and shall not be construed more strictly against one party than the other because it may have been drafted by one of the parties. As used herein, "shall" is always mandatory. In the event of any legal proceedings arising from or related to this Lease: (1) each party shall bear its own attorney's fees, including appeals; (2) for civil proceedings, the parties hereby consent to trial by the court and waive the right to jury trial.
- 21. <u>Non-Waiver</u>. No District waiver of Lessee's non-compliance with any provision of this Lease shall be deemed a waiver at any time thereafter of the same or other provision hereof. No delay or failure by the District to re-enter

- the Property or exercise any right or option hereunder shall constitute a waiver thereof or be considered exhausted or discharged by its exercise in one or more instances. All District rights or remedies under this Lease are cumulative, and no one of them shall be exclusive of the other or exclusive of any remedies provided by law.
- 22. Radon Gas. Pursuant to the provisions of section 404.056(8), Florida Statutes, the District hereby notifies Lessee as follows with respect to the Property: "Radon is a naturally occurring radioactive gas that, when it has accumulated in a building in sufficient quantities, may present health risks to persons who are exposed to it over time. Levels of radon that exceed federal and state guidelines have been found in buildings in Florida. Additional information regarding radon and radon testing may be obtained from your county public health unit."
- 23. <u>Entire Agreement</u>. This Lease constitutes the entire agreement of the parties. There are no understandings dealing with the subject matter of this Lease other than those contained herein. This Lease may not be modified except in writing signed by the parties or their authorized representatives.

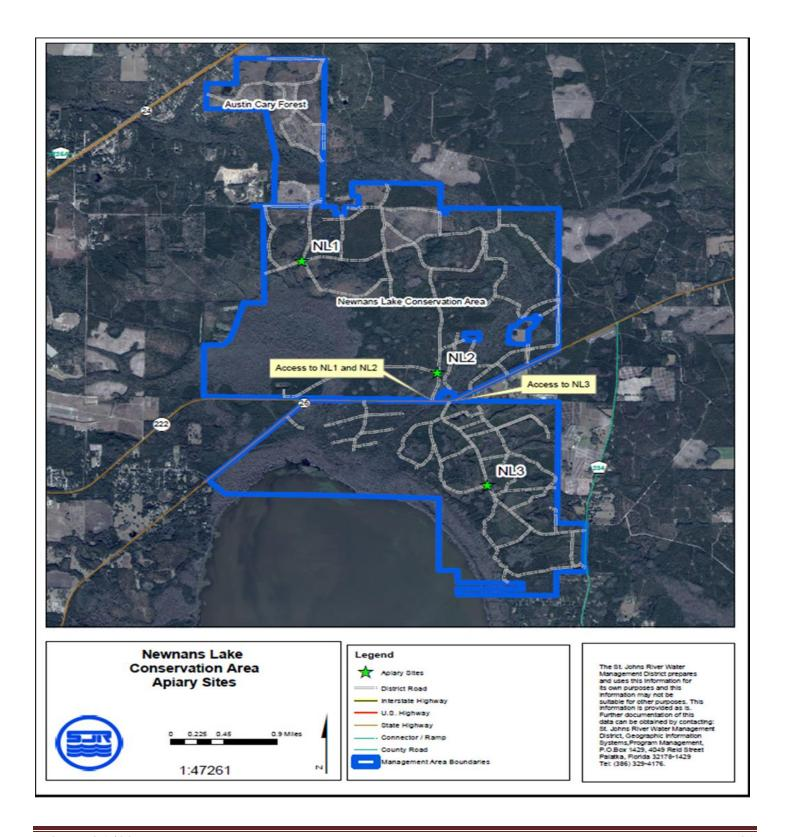
(INTENTIONALLY LEFT BLANK)

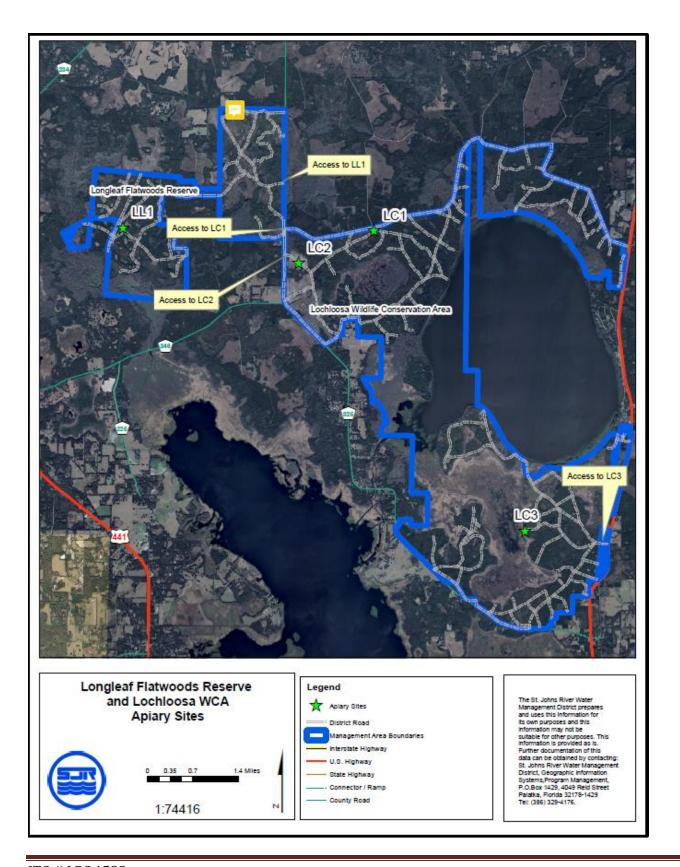
IN WITNESS WHEREOF, District and Lessee have made and duly executed this Lease on the day and year first above written. This Lease may be executed in separate counterparts, which shall not affect its validity.

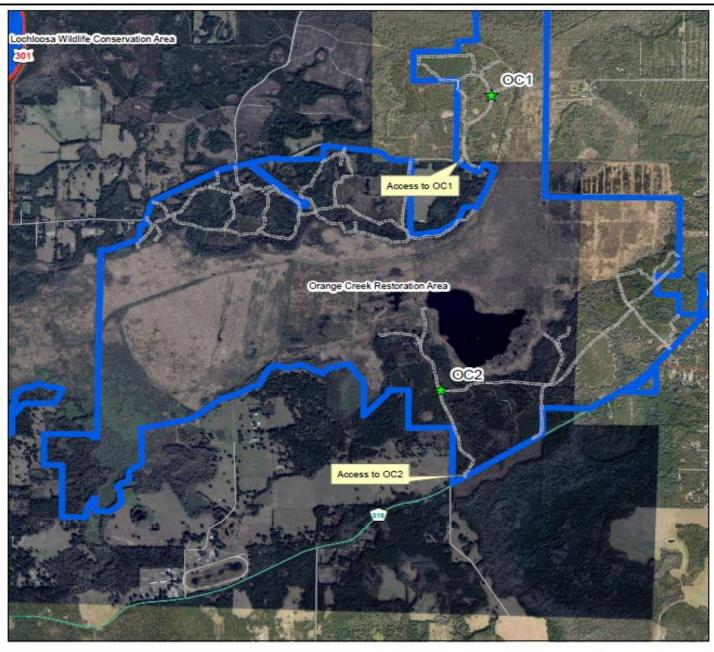
ST. JOHNS RIVER WATER MANAGEMENT DISTRICT

	Ву:
	ANN B. SHORTELLE, Ph.D. Executive Director
ATTEST:	
WILLIAM ABRAMS General Counsel, SJRWMD	
Approved as to form and legality:	
SJRWMD	
	LESSEE
Signed, sealed and delivered	
In our presence as witnesses:	
	Ву:
Print Name	Name:
	Its: Owner
- <u></u> -	Date:
Print Name	

EXHIBIT "A" - MAPS










The St. Johns River Water
Management District prepares
and uses this information for
its own purposes and this
information may not be
suitable for other purposes. This
information is provided as is.
Purther documentation of this
data can be obtained by contacting:
St. Johns River Water Management
District, Geographic Information
Systems, Program Management,
P.O.Box 1429, 4049 Reid Street
Palatka, Florida 32178-1429
Tet (385) 329-4176.







The St. Johns River Water
Management District prepares
and uses this information for
ts own purposes and this
information may not be
suitable for other purposes. This
information is provided as is.
Further documentation of this
data can be obtained by contacting:
St. Johns River Water Management
District, Geographic Information
Systems, Program Management,
P.O.Box 1429, 4049 Reid Street
Palatka, Florida 32178-1429
Tet: (385) 329-4176.



SITE LOCATIONS

Apiary ID	Parcel #	Parcel Name	rcel Name Conservation Area		County
NL1	17664-001-000	2004-002-P1	Newnans Lake Conservation Area	West	Alachua
		Rayonier Forest			
NIT O	17.07.001.000	Resources, L.P	N I I C	XX	A 1 1
NL2	17687-001-000	1998-006-P1 Arthur Gladstone	Newnans Lake Conservation Area	West	Alachua
NL3	17725-000-000	2000-035-P1	Newnans Lake Conservation Area	West	Alachua
INLS	17723-000-000	NPC Timber, Inc.	Newhans Lake Conservation Area	West	Alaciiua
LL1	16319-001-000	2007-027-P1	Longleaf Flatwoods Reserve	West	Alachua
		Rayonier Forest			
		Resource, L.P.			
LC1	18253-001-000	1993-045-P1	Lochloosa Wildlife Conservation Area	West	Alachua
		Nekoosa Packaging			
LC2	18255-000-000	Corporation 1993-045-P1	Lochloosa Wildlife Conservation Area	Wast	A 1 1
LC2	18255-000-000	Nekoosa Packaging	Localoosa Wildlife Conservation Area	West	Alachua
		Corporation			
LC3	20173-000-000	1993-045-P1	Lochloosa Wildlife Conservation Area	West	Alachua
200	20178 000 000	Nekoosa Packaging		,,,,,,,,,,,,,,,,,,,,,,,,,,,,,,,,,,,,,,,	111001100
		Corporation			
OC1		1996-103-P1	Orange Creek Restoration Area	West	Alachua
	20229-001-000	Oklawaha Farm, Inc.			
OC2	03327-000-00	1996-103-P1	Orange Creek Restoration Area	West	Marion
001	1,057,000,00	Oklawaha Farm, Inc.		XX	3.6
SS1	16057-000-00	2015-004-P1	Silver Springs Forest Conservation Area	West	Marion
SS2	16131-000-00	Rayonier Atlantic 2014-009-P1	Silver Springs Forest Conservation Area	West	Marion
552	10131-000-00	Rainey	Shver Springs Forest Conservation Area	West	Warion
SS3	16128-000-00	2015-004-P1	Silver Springs Forest Conservation Area	West	Marion
.= .= -		Rayonier Atlantic	1 8		
RC1	11-10-25-0000-0010-0010	2001-061-P1	Rice Creek Conservation Area	West	Putnam
		Plum Creek			
RC2	03-10-25-0000-0010-0020	2001-061-P1	Rice Creek Conservation Area	West	Putnam
D.C.S	25 00 25 0000 2212 2213	Plum Creek			
RC3	37-09-25-0000-0010-0010	2001-061-P1	Rice Creek Conservation Area	West	Putnam
RC4	06-10-26-0000-0020-0010	Plum Creek 2008-004-P1	Rice Creek Conservation Area	West	Dutnem
NC4	00-10-20-0000-0020-0010	Motes	RICE CIECK CONSCIVATION ATEA	west	Putnam
RC5	06-10-26-0000-0010-0000	2008-004-P1	Rice Creek Conservation Area	West	Putnam
1100	00 10 20 0000 0010 0000	Motes	The Creek Conservation Thea	77 050	1 atiluiii

Exhibit "B"

Florida Department of Agriculture and Consumer Services Division of Plant Industry

BEEKEEPER COMPLIANCE AGREEMENT – BEST MANAGEMENT REQUIREMENTS FOR MAINTAINING EUROPEAN HONEY BEE COLONIES

Chapter 586.10 (1), F.S. / Rule 5B-54.0105, F.A. C.

1911 SW 34 Street/P.O. Box 147100, Gainesville, FL 32614-7100 Phone: (352) 395-4633 / Fax: (352) 395-4624

1. NAME & MAILING ADDRESS OF OWNER OR AGENT:

2. APIARY(IES) LOCATIONS BY COUNTY

- 3. REGULATED ARTICLE(S): Honey bee colonies
- 4. APPLICABLE STATE QUARANTINE(S) OR REGULATIONS:

193.461, 570.32, 586.10 (1), Florida Statutes, and Chapter 5B-54, Florida Administrative Code.

Signature of this document indicates adherence to the following requirements and establishes compliance with Chapter 586, Florida Statutes. Beekeepers keeping bees in areas that are not classified as agricultural pursuant to Section 193.461, Florida Statutes, must adhere to these guidelines. The guidelines are recommended, but not required for beekeepers keeping bees in areas classified as agricultural pursuant to section 193.461, Florida Statutes.

BEST MANAGEMENT REQUIREMENTS FOR MAINTAINING EUROPEAN HONEY BEE COLONIES ON NON-AGRICULTURAL LANDS

The colony density limits in areas not classified as agricultural pursuant to Section 193.461, Florida Statutes, below, minimize potential conflict between people and honey bees and beekeepers following the BMRs outlined in this document. The honey bee colony requirements /densities may not be exceeded except under a special permit issued by the Director of the Division of Plant Industry in accordance with the requirements of Rule 5B-54.0105(3), F.A.C.

- 1. The placement of honey bee colonies on **non-agricultural private lands** must agree to and adhere to the following stipulations:
 - A. When a colony is situated within 15 feet of a property line, the beekeeper must establish and maintain a flyway barrier at least 6 feet in height consisting of a solid wall, fence, dense vegetation or combination thereof that is parallel to the property line and extends beyond the colony in each direction.
 - B. All properties, or portions thereof, where the honey bee colonies are located must be fenced, or have an equivalent barrier to prevent access, and have a gated controlled entrance to help prevent unintended disturbance of the colonies.
 - C. No honey bee colonies may be placed on public lands including schools, parks, and other similar venues except by special permit letter issued by the Director of the Division of Plant Industry and written consent of the property owner.
- 2. Honey bee colony densities on non-agricultural private land are limited to the following property size to colony ratios:
 - A. One quarter acre or less tract size 3 colonies. Colony numbers may be increased up to six colonies as a swarm control measure for not more than a 60-day period of time.
 - B. More than one-quarter acre, but less than one-half acre tract size 6 colonies. Colony numbers may be increased up to 12 colonies as a swarm control measure for not more than a 60-day period of time.
 - C. More than one-half acre, but less than one-acre tract size 10 colonies. Colony numbers may be increased up to 20 colonies as a swarm control measure for not more than a 60-day period of time.
 - D. One acre up to two and a half acres 15 colonies. Colony numbers may be increased up to 30 colonies as a swarm control measure for not more than a 60-day period of time.
 - E. Two and a half to five acres 25 colonies. Colony numbers may be increased up to 50 colonies as a swarm control measure for not more than a 60-day period of time.
 - F. Five up to 10 acres 50 colonies. Colony numbers may be increased up to 100 colonies as a swarm control measure for not more than a 60-day period of time.

- G. Ten or more acres 100 colonies. The number of colonies shall be unlimited provided all colonies are at least 150 feet from property lines.
- 3. Beekeepers must provide a convenient source of water on the property that is available to the bees at all times so that the bees do not congregate at unintended water sources.
- 4. Beekeepers must visually inspect all honey bee colonies a minimum of once a month to assure reasonable colony health including adequate food and colony strength. If upon inspection honey bees appear to be overly aggressive the beekeeper shall contact their assigned apiary inspector for an assessment.
- 5. Re-queen collected swarms, new colonies and maintain colonies with queens or queen cells from EHB queen producer(s).
- 6. Practice reasonable swarm prevention techniques as referenced in University of Florida's Institute of Food and Agricultural Sciences extension document "Swarm Control for Managed Beehives", ENY 160, published November 2012.
- 7. Do not place apiaries within 150 feet of tethered or confined animals or public places where people frequent. (Examples day care centers, schools, parks, parking lots, etc.)
- 8. Do not place colonies in an area that will impede ingress or egress by emergency personnel to entrances to properties and buildings.
- Deed restrictions and covenants that prohibit or restrict the allowance for managed honey bee colonies within their established jurisdictions
 take precedence and as a result supersede the authority and requirements set forth in Chapter 586 Florida Statutes and Rule Chapter 5B-54,
 Florida Administrative Code.

It shall be presumed for purposes of this article that the beekeeper is the person or persons who own or otherwise have the present right of possession and control of the tract upon which a colony or colonies are situated. The presumption may be rebutted by a written agreement authorizing another person to maintain the colony or colonies upon the tract setting forth the name, address, and telephone number of the other person who is acting as the beekeeper.

5. AUTHORIZED SIGNATURE	6. PRINTED NAME &	TITLE	7. DATE SIGNED	
The affixing of the signatures below will validate this agreement, which shall remain in effect necessary or revoked for noncompliance. All previous versions of this compliance agreement document.	8. AGREEMENT NUMBER			
document.			9. DATE OF AGREEMENT	
10. OFFICIAL NAME & TITLE		11. OFFICIAL ADDRESS		
		Division of Plant Industry A Section		
12. OFFICIAL SIGNATURE		P.O. Box 147100 Gainesvill	le, FL 32614-7100	